

9400 36TH AVENUE NORTH, NEW HOPE, MN 55427

FOR LEASE



Lease Rate: \$16.00 SF/yr (NNN)

Lot Size: 3.71 Acres

Year Built: 1972

Building Size: 22,000 SF

Renovated: 2009

36th Ave N

Map data ©2022

- Located off Hwy 169 & 36th Avenue exit
- 90,000+ daily traffic counts
- Strong demographics
- Anchored by Caribou Coffee
- Freeway signage available

JGM PROPERTIES

1224 W. 96 St. Bloomington, MN 55431 612.290.1037 www.JGMproperties.com For More Information Contact: **ELI RUSSELL**612.290.1037

elir@jgmproperties.com



9400 36TH AVENUE NORTH, NEW HOPE, MN 55427

FOR LEASE







JGM PROPERTIES

1224 W. 96 St. Bloomington, MN 55431 612.290.1037 www.JGMproperties.com For More Information Contact: **ELI RUSSELL**612.290.1037
elir@jgmproperties.com



9400 36TH AVENUE NORTH, NEW HOPE, MN 55427

FOR LEASE

PROPERTY OVERVIEW

This property offers several sizes (ranging from 800 square feet to 5,000 square feet). The best part about JGM offering several different spaces in the same building is that we are able to customize any space to fit your exact needs.

LOCATION OVERVIEW

JGM Properties has small to medium size retail spaces available for lease at the Caribou Corner building located at the top of the 36th Avenue exit off Hwy 169 in New Hope, just a few miles south of I-94.

PROPERTY HIGHLIGHTS

Located off Hwy 169 near I-94

Close proximity to Plymouth, Golden Valley, Maple Grove, Crystal, St Louis Park, and Minneapolis

Anchored by Caribou Coffee

Freeway signage available

90,000+ daily traffic counts

Custom build-outs available

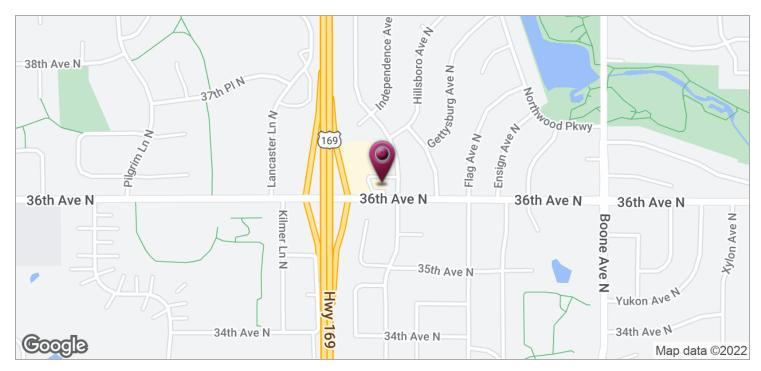


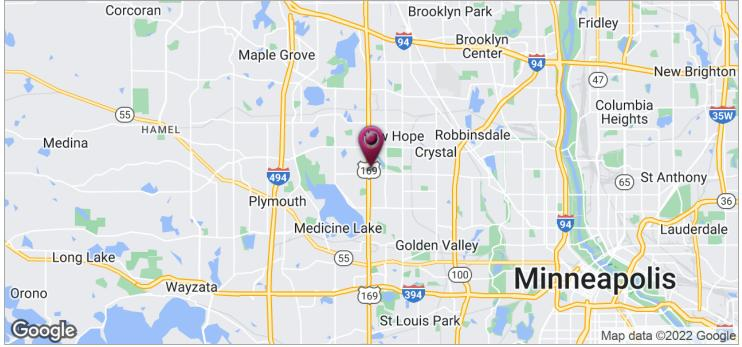




9400 36TH AVENUE NORTH, NEW HOPE, MN 55427

FOR LEASE



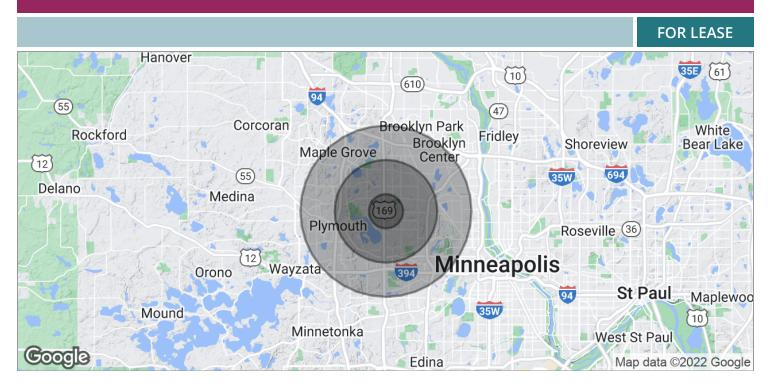


JGM PROPERTIES

1224 W. 96 St. Bloomington, MN 55431 612.290.1037 www.JGMproperties.com For More Information Contact: **ELI RUSSELL**612.290.1037
elir@jgmproperties.com



9400 36TH AVENUE NORTH, NEW HOPE, MN 55427



POPULATION	1 MILE	3 MILES	5 MILES	
TOTAL POPULATION	10,551	80,991	209,061	
MEDIAN AGE	38.0	39.0	38.4	
MEDIAN AGE (MALE)	37.0	37.8	37.3	
MEDIAN AGE (FEMALE)	38.5	40.3	39.3	
HOUSEHOLDS & INCOME	1 MILE	3 MILES	5 MILES	
TOTAL HOUSEHOLDS	4.468	33,867	88.316	
	.,	55/557	/	
# OF PERSONS PER HH	2.4	2.4	2.4	
# OF PERSONS PER HH AVERAGE HH INCOME	,	•	,-	

^{*} Demographic data derived from 2020 ACS - US Census